

### River Bend Boundary Line Adjustment Update

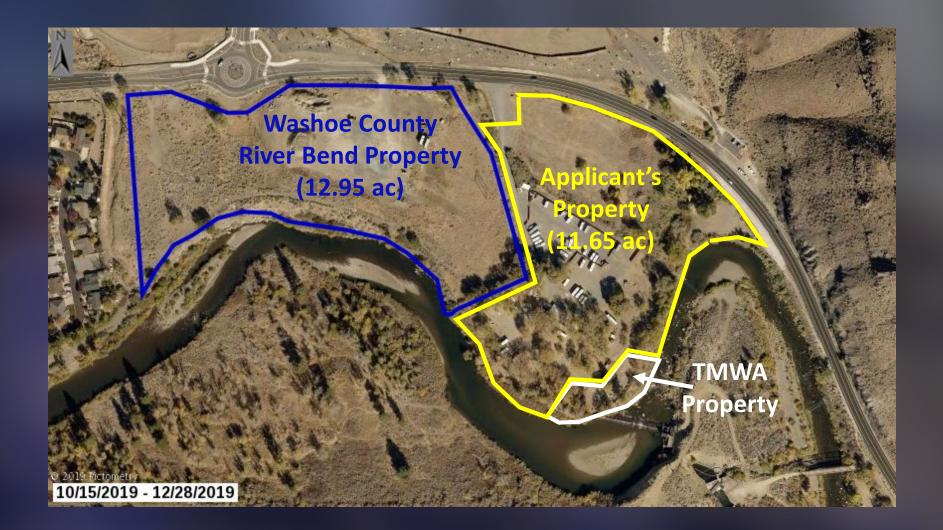
#### Washoe County Open Space and Regional Park Commission



June 2, 2020

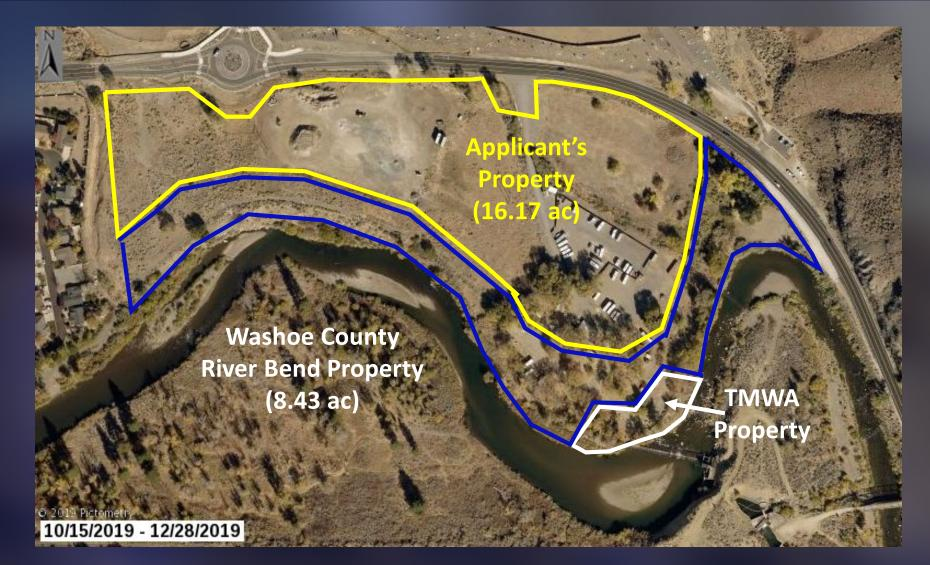














## **Existing River Bend Property**



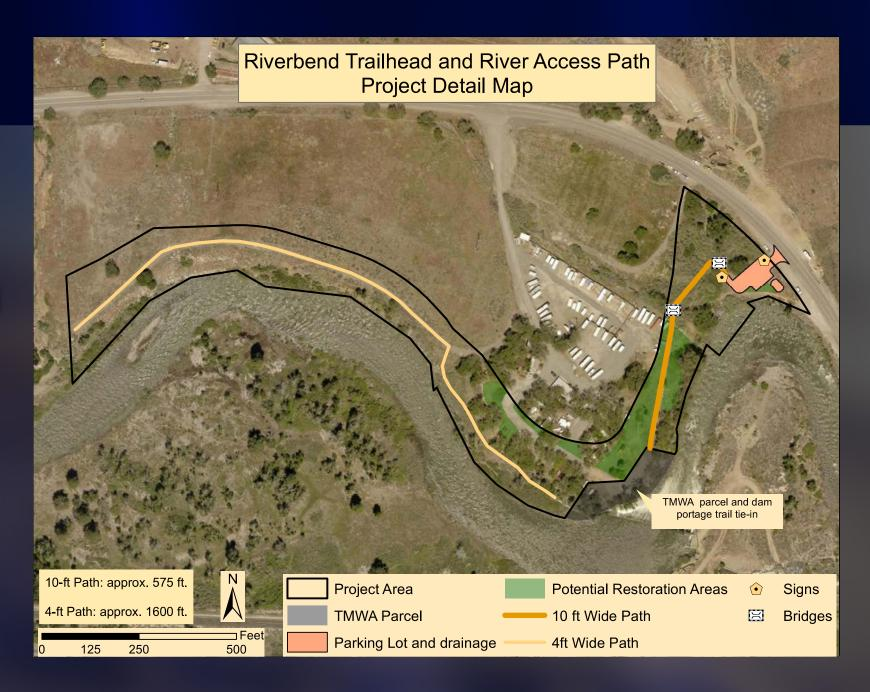


## **Resulting River Bend Property**





#### Project Coordination





# **Steps Completed**

- 1. Park Commission recommended that staff negotiate the agreement June 2019
- 2. Staff and the applicant negotiated terms, which included conducting an appraisal, identifying easements and working on agreement language June 2019 to Present
- 3. City of Reno approved a special use permit for construction of the parking lot and path April 2020
- 4. Board of County Commissioners directed staff to conduct the BLA and approved several agreements May 2020
- 5. Staff submitted a grant application for the trailhead, trail and parking area May 2020



- 1. Execute the agreements transferring the deed restriction
- 2. File a quiet title action
- 3. Submit the BLA application to the City of Reno AND publish the required notifications
- 4. Finalize the covenants, agreements, and easements associated with the proposed BLA
- 5. BCC review and potential approval of the covenants, agreements and easements
- 6. Record the BLA and associated documents

